DIVISION COMPLETE STREETS PROJECT

EXTENDING AN IMPORTANT CONNECTION


Division Street is a gateway to the Humboldt Park Community and an important connection from the westside to the lakefront. It provides a vital connection to citywide amenities such as Humboldt Park and the National Museum of Puerto Rican Arts and Culture, as well as important local destinations such as schools, parks, grocery stores, and local businesses.

However, the existing wide lanes and high vehicle speeds make Division a barrier for neighborhood residents trying to access their local amenities, whether they walk, bike, drive, or ride transit.

Typical Experiences Along the Corridor



People biking on the sidewalk suggests they don't feel safe on the street



It's difficult to cross Division to access the park and local businesses



Wide and undefined travel lanes encourage speeding



Families and children travel on Division each day

Neighborhood Connections

Many neighborhood destinations are located on or near Division. This project is part of a growing neighborhood network that helps people access schools, parks, and local businesses



Humboldt Park is a destination for families, residents and visitors

Citywide Connections

Division St is a key corridor which crosses barriers, connects multiple neighborhoods, and serves regional destinations. This project aims to enhance these qualities.



Division is a gateway to the Humboldt Park neighborhood



DIVISION COMPLETE STREETS PROJECT

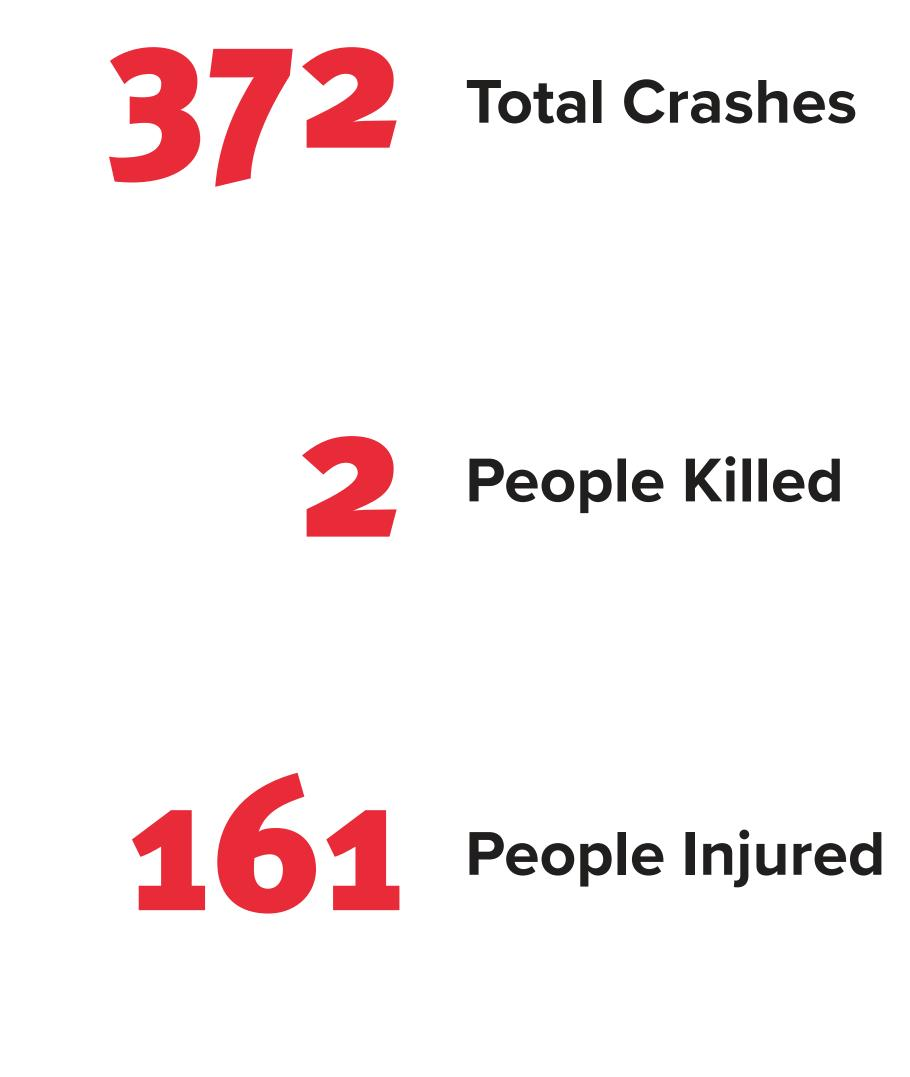
SAFETY ON DIVISION STREET

Why Does Division Need Safety Improvements?



Humboldt Park is in a High Crash Area. It experiences a disproportionately high number of crashes compared to other communities in Chicago.

Crashes On Division: Grand To California, 2018-2022



For more information: chicago.gov/completestreets



People walking and biking on Division are disproportionately injured in crashes.

Every Crash

Involving People Walking or Biking Resulted in Injury

These Crashes Made Up



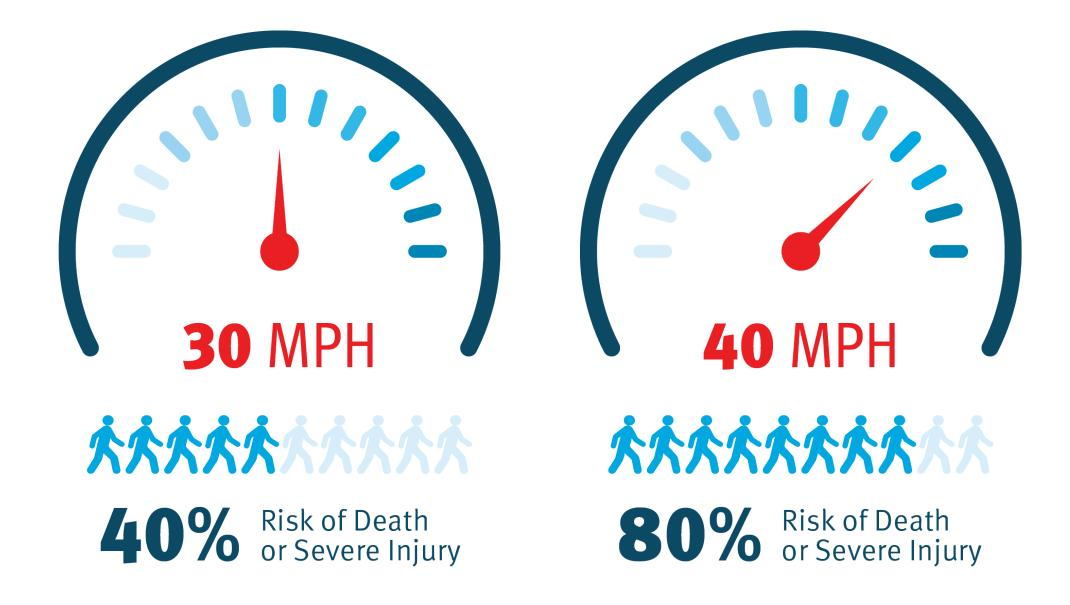
of All Injury Producing Crashes



2,200 vehicles exceed the speed limit on Division each day, with top speeds over 60 mph.

Higher Speeds Increase Risk of Death and Injury







DIVISION COMPLETE STREETS PROJECT


SAFER STREETS FOR EVERYONE





For more information: chicago.gov/completestreets







2

3

The prior design didn't reflect how people use the street —walking, biking, and taking transit

2 3 (4)



MILWAUKEE AVENUE **CASE STUDY**

Why Were These Safety **Improvement Needed?**

The section of Milwaukee between Western and California was identified as a Vision Zero High Crash Corridor

Milwaukee Avenue experienced a high number of crashes for people walking and biking

Results Of Safety Improvements

Crashes Decreased for All Modes

Injury Producing Crashes Decreased -51%

Pedestrian Crashes Significantly Reduced

Lower Motor Vehicle Speeds